

FOR SALE OFFICE / WAREHOUSE

664 Lemay Ferry Rd • Saint Louis, MO 63125



- · Located at the corner of 2 busy thoroughfares
- Only 0.64 miles from I-55
- Across from QuikTrip & Walgreens
- · In a densely populated St. Louis County
- About 10,000 SF office & 7,000 SF Warehouse
- 10 Private offices/classrooms, conference room & a bar
- · 2 Garage doors; a man-door in the warehouse
- Zoned C2; Opportunity Zone

PRICE REDUCED! Offered at: \$1,350,000 \$1,200,000

For Information, Contact Agent:

Lily Seymour, MBA, CCIM Office: 314-820-1124 Cell: 314-277-5485 Seymour@realtyexchangeweb.com

Information contained herein has been obtained from the owner of the property or other sources. The Brokers do not guarantee the accuracy of this information. Sellers and Brokers make no representation as to the environmental or other conditions of the property and recommend that Purchaser(s) investigate fully.

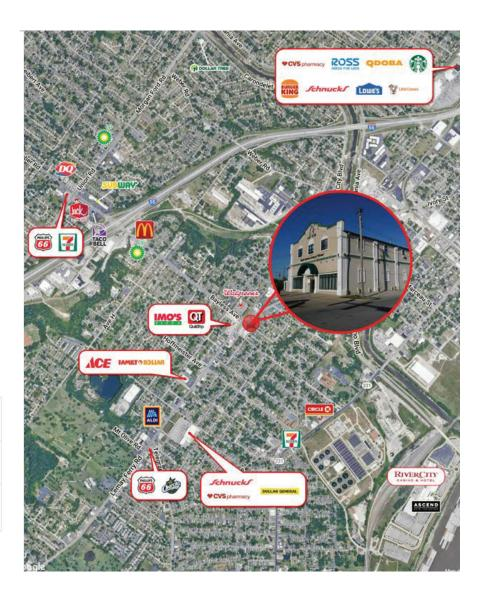


FOR SALE OFFICE / WAREHOUSE

664 Lemay Ferry Rd • Saint Louis, MO 63125

	Ĉ		<u> </u>
	Population Estimate	Number of Households	Average HH Income
1 Mile	12,215	5,129	\$65,477
3 Miles	102,204	45,845	\$74,124
5 Miles	259,530	119,043	\$81,950

Collection Street	Cross Street	VPD
1-55	BAYLESS AVE	18,031
BAYLESS AVE	LEMAY FERRY RD	10,398
LEMAY FERRY RD	RIVER CITY BLVD	9,128

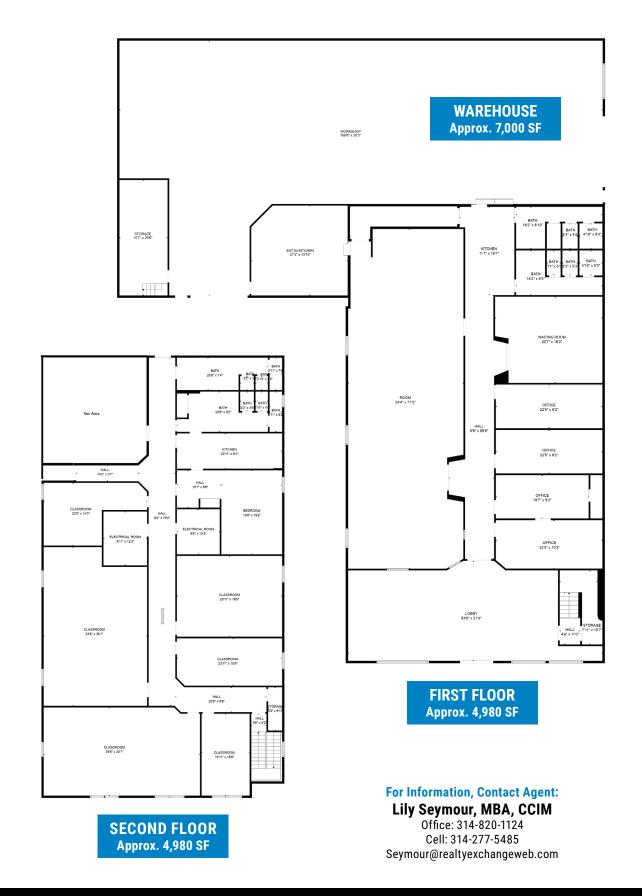


For Information, Contact Agent:

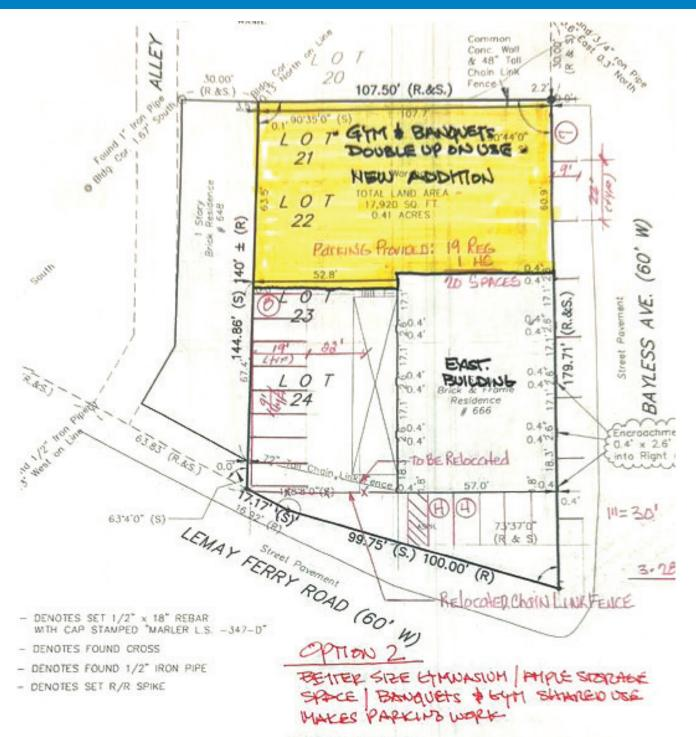
Lily Seymour, MBA, CCIM

Office: 314-820-1124 Cell: 314-277-5485 Seymour@realtyexchangeweb.com









SURVEYOR'S STATEMENT

THIS IS TO CERTIFY AT THE REQUEST OF LUXEMBERG REALITY CO., WE HAVE DURING THE MONTH OF OCTOBER 2002, PERFORMED A BOUNDARY RETRACEMENT AND IMPROVEMENT LOCATION SURVEY ON THE SOUTH PARTS OF LOTS 21, 22, AND 24 IN BLOCK 7 OF FROST'S ADDITION TO LUXEMBURG, A SUBDIVISION RECORDED IN PLAT BOOK 10 PAGE 27 IN TH LOUIS COUNTY LAND RECORDS OFFICE IN ST. LOUIS COUNTY, MISSOURI, AND THE RESULTS OF SAID SURVEY ARE CORRI REPRESENTED ON THIS DRAWING:

THAT THE SAID SURVEY WAS EXECUTED IN COMPLIANCE WITH THE CURRENT MISSOURI MINIMUM STANDARDS FOR PROPE BOUNDARY SURVEYS URBAN CLASS PROPERTIES AS SET FORTH BY THE MISSOURI BOARD FOR ARCHITECTS, PROFESSION ENGINEERS AND LAND SURVEYORS AND BY THE MISSOURI DEPARTMENT OF NATURAL RESOURCES DIVISION OF GEOLOGY LAND SURVEY, EFFECTIVE 12/30/94, AND LAST REVISED SEPTEMBER, OF 2000